COUNCIL EXECUTIVE REPORT

MAY / 2021



MaranaAZ.gov/Council-Reports

INTRODUCTION

This issue of the Council Executive Report provides a summary of the Town's performance during May 2021. The information is organized in sections based on the Town's General Plan:

LAND MANAGEMENT: How Marana plans to use the land and where the Town expects growth.

BUILT ENVIRONMENT: Man-made structures built on the land. It is used to describe all structures, facilities and other physical infrastructure, and includes urban and rural development, telecommunications, utility networks, transportation systems, and sewer treatment and conveyance systems.

RESOURCE MANAGEMENT: Provides guidance in managing Marana's renewable and non-renewable resources. Elements include open space and trails, cultural resources, water resources and energy.

PEOPLE AND COMMUNITY: Marana values its citizens, businesses and visitors and strives to create a high quality of life. This theme ensures that citizen, business and visitor needs are addressed equally and includes public safety, parks and recreation, economic vitality and community involvement.

COUNCILMEMBERS

Mayor Ed Honea
Vice Mayor Jon Post
Councilmember Patti Comerford
Councilmember Jackie Craig
Councilmember Herb Kai
Councilmember John Officer
Councilmember Roxanne Ziegler

TABLE OF CONTENTS

LAND MANAGEMENT Development Projects	4
BUILT ENVIRONMENT	
Capital Improvement Projects	7
May Permitting Report	
RESOURCE MANAGEMENT Water Connections & Service Provision	10
PEOPLE AND COMMUNITY	
New Businesses	11
Public Services	12

LAND MANAGEMENT

This list outlines Development Services projects in May. Projects can be in process for various lengths of time and will show up for several months after initial submittal until completed.

RESIDENTIAL

1. Gladden II Block 37 Lots 1-212 Final Plat

(NEW) Size: 212 lots / 52.3 acres Applicant: Rick Engineering Co. **Status:** 1st submittăl under review Submittal 1

2. Canyon Pass II Replat Size: 2 lots / 12.7 acres Applicant: Timothy P. Flynn Status: 1st submittal under review Submittal 1

3. Gladden II Block 33 Final Plat

Size: 120 lots / 28.4 acres Applicant: Rick Engineering Co. Status: 1st submittal under review Submittal 1

4. Gladden II Block 35 Replat Final Plat Size: 3 lots / .48 acres Applicant: Rick Engineering Co. Status: 2nd submittal under review Submittal 2

5. Sierra Pointe Final Plat Size: 27 lots / 3.1 acres Applicant: A.F. Sterling

Status: 2nd submittal under review Submittal 2

6. Scenic Estates Final Plat Size: 20 lots / 3.1 acres Applicant: Scenic Estates, LLC Status: 1st submittal under review

7. Saguaro Bloom 7C Prelim Plat Lots 380-496 Size: 116 lots / 29.6 acres Applicant: D.R. Horton **Status:** 2nd submittal under review Submittal 2

8. Tortolita 30 Prelim Plat, Lots 1-82 Size: 82 lots / 29.6 acres Applicant: Bowman Consulting, LLC Status: 1st submittal under review Submittal 1

9. Alexander Apartments Final Plat Size: 9.5 acres

Applicant: Perry Engineering Status: 2nd submittal under review Submittal 2

10. Sunset Gallery Minor Land Division Size: 2 lots / 2 acres Applicant: Douglas Smith

Status: 2nd submittal under review

Submittal 2

COMMERCIAL NEW BUILD

1. New Shell Building @ Twin Peaks+Silverbell

(NEW) New construction of a commercial shell New construction of a commercial shell Peaks a building at the SE corner of Twin Peaks and Silverbell Rd

Applicant: Stickley Design Group Architects **Status:** 1st submittal under review

2. Parsons Steel Fabrication Equipment Bldg

New construction of an equipment building at the SW corner of Hardin Rd. and Wentz Rd. **Applicant**: Joe Parsons

Status: 1st submittal under review

3. Marana Technology Campus Block Plat

A proposed subdivision consisting of two lots at the SW corner of Tangerine Rd and Breakers Rd.

Applicant: KAEKO Engineers, Inc. Status: 1st submittal under review

4. National Self Storage

A development plan package for a new self storage facility, located SW of the Silverbell and Continental Reserve Loop intersection.

Applicant: RKAA Architects Status: 1st submittal under review

5. Silverbell Gateway Distribution Center A proposed distribution center at the NE corner of Ina Rd. and Silverbell Rd. Applicant: Rick Engineering Status: 1st submittal under review

6. Cortaro Ranch Ph2 Lots 6a/6b Final Plat

A proposed subdivision consisting of two lots at the NE corner of Cortaro Rd. and Joplin Ln. Applicant: Beck Consulting Engineers, Inc. Status: 4th submittal under review

7. QuikTrip 1469 Final Plat

A proposed subdivision consisting of 2 lots at the NE corner of Ina and Starcommerce Way. Applicant: QuikTrip Corp. Status: 3rd submittal under review

8. Ventana Logistics Expansion
A development plan for construction of new storage and office of 60k sq/ft.
Applicant: Cypress Civil Development Status: 3rd submittal under review

9. In-Self Storage RV Parking Project

A development plan package for a self storage RV parking project loacted on Travel Center Dr. SW of the Orange Grove and Thornydale Intersection Applicant: Mitch Larson

Status: 2nd submittal under review

LAND MANAGEMENT

This list outlines Development Services projects in May. Projects can be in process for various lengths of time and will show up for several months after initial submittal until completed.

COMMERCIAL REMODEL

1. Filiberto's (NEW)
A proposed tenant improvement on an existing building to convert from new shell building to restaurant.

Applicant: Stickley Design Group Architects

2. QuikTrip Store 1465 (NEW)

A proposed tenant improvement on an existing building to remodel the interior. **Applicant:** Tucson Expediting & Development

3. Jimmy's Pita and Poke (NEW)
A proposed tenant improvement on an existing building to install additional HVAC systems.

Applicant: KC Mechanical Engineers

4. Circle K Store 3394 (NEW)

A proposed tenant improvement on an existing building to remodel the interior. **Applicant:** KE Design LLC

Burger King

A proposed tenant improvement on an existing building to remodel the interior. **Applicant:** AGC Architectural

Herb Dr.

A proposed tenant improvement to an existing building to add new non-loading partitiŏns.

Applicant: Javier Vargas

7. Botanica

A proposed tenant improvement on an existing building to remodelt apprx 3,000 square feet for retail sales.

Applicant: Elgin Bresler Architects

LAND USE

1. Camino de Oeste Rezone (NEW)

Size: 34.3 acres

Applicant: Paradigm Land Design LLC **Status:** 1st submittal under review

Deebet Estates Rezone (NEW)

Size: 17.68 acres Applicant: The Planning Center Status: 1st submittal under review

Gladden II Specific Plan Amdt. 3

Size: 310.42 acres

Applicant: The Planning Center, Rick Engr.

Status: 1st submittal under review

4. Cypress Gardens Rezone Size: 46 acres

Applicant: The Planning Center Status: 1st submittal under review

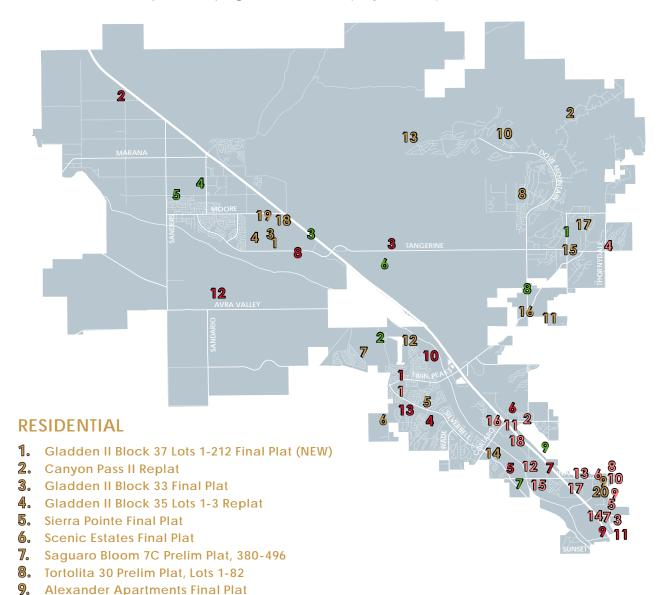
Remington Ranch Rezone

Size: 75.4 acres

Applicant: Paradigm Land Design LLC Status: 1st submittal under review

LAND MANAGEMENT

This map shows the locations of Development Services projects in May. Please refer to the previous page or the <u>online projects map</u> for more details.



COMMERCIAL NEW BUILD

10. Sunset Gallery Minor Land Division

- 1. New Shell Building @ Twin Peaks+Silverbell (NEW)
- 2. Parsons Steel Fabrication Equipment Bldg (NEW)
- 3. Marana Technology Campus Block Plat (NEW)
- . Walana recimology campus block riat (NEV
- 4. National Self Storage
- 5. Silverbell Gateway Distribution Center
- 6. Cortaro Ranch Ph2 Lots 6a/6b Final Plat
- **7**. QuikTrip 1469 Final Plat
- 8. Ventana Logistics Expansion
- **9**. In-Self Storage RV Parking Project

COMMERCIAL REMODEL

- 1. Filiberto's (NEW)
- 2. QuikTrip Store 1465 (NEW)
- 3. Jimmy's Pita and Poke (NEW)
- 4. Circle K Store 3394 (NEW)
- **5**. Burger King
- 6. Herb Dr.
- 7. Botanica

LAND USE

- 1. Camino de Oeste Rezone (NEW)
- 2. Deebet Estates Rezone (NEW)
- 3. Gladden Farms II Specific Plan Amdt. 3
- 4. Cypress Gardens Rezone
- 5. Remington Ranch Rezone

ADDITIONAL RESOURCES: Online Projects Map / Public Notices / Public Hearing Search

BUILT ENVIRONMENT

CAPITAL DESIGN & CONSTRUCTION REPORT

The table tracks the process of major construction and design projects in the Town of Marana. Visit the Current & Proposed Projects Map for a comprehensive list.

DESIGN

1. Lon Adams Road Reconstruction

Description: Reconstruction of Lon Adams Rd from Grier Rd to Barnett Rd. This project will replace the existing pavement section, add sidewalks, ADA sidewalk ramps, lighting, landscaping, and will improve the drainage for the road and Ora Mae Harn Park.

Budget: \$4,130,000

Status: 100% Design Construction Timeline: FY 2022

2. Shared Use Path, Cal Portland Extension

Description: Connecting the Shared Use Path

across the Cal Portland property.

Budget: \$3,000,000 Status: 95% Design

3. Twin Peaks Rd., Rattlesnake Pass Widening

Description: Widening of Rattlesnake Pass at Twin

Peaks on the W side of I10.

Budget: \$13,300,000 Status: 30% Design

CONSTRUCTION

4. Adonis Road Extension

Description: Construction of a 3 mile long, 2 lane roadway, providing secondary access for the Adonis and San Lucas communities, from W Grier Rd to W Tangerine Rd.

Budget: \$4,700,000

Status: 100% Construction and closed out

5. Court Jury Assembly Room

Description: A tenant improvement to expand the

jury room at the existing Courts building

Budget: \$500,000 Status: 5% Construction

6. Gladden Farms School HAWK Signal

Description: Sidewalks infill along Tortolita Rd between Dove Mountain Fire Station and Bajada

Drive.

Budget: \$280,000

Status: 95% Construction

7. TABY Downtown Roundabout

Description: Installation of landscape/hardscape

beautification in Downtown Marana

Budget: \$400,000 Status: 0% Construction

8. 2021 Pavement Preservation Program

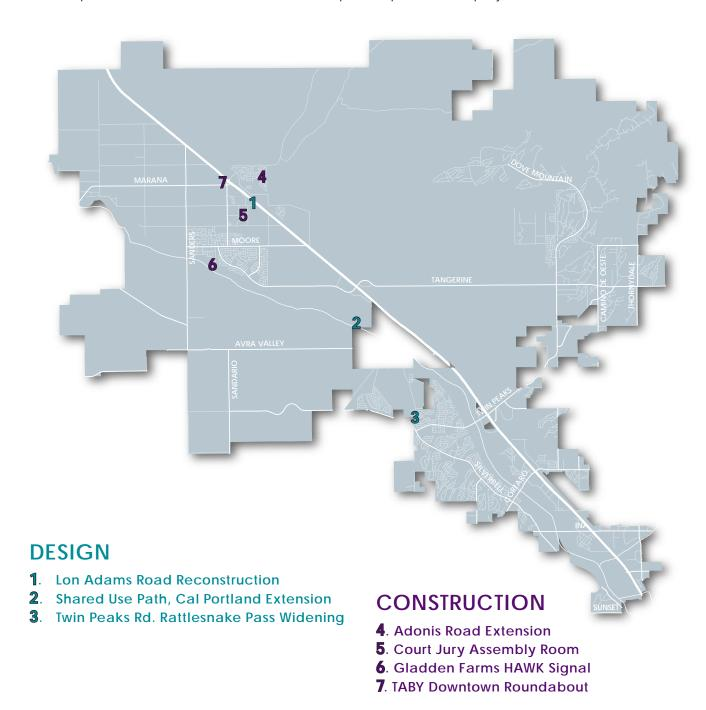
Description: Community-wide pavement preservation efforts for the Town of Marana.

Budget: \$1,400,000 Status: 30% Construction

BUILT ENVIRONMENT

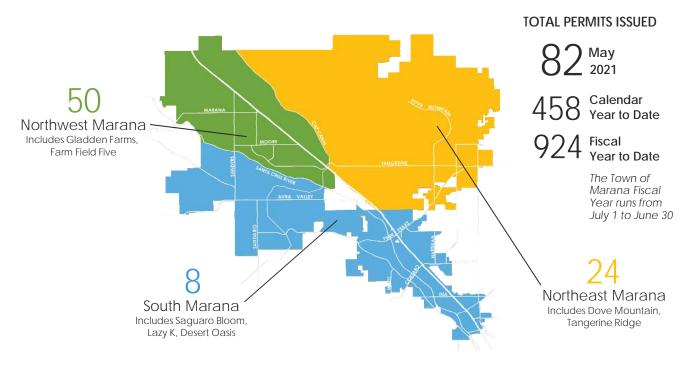
CAPITAL DESIGN & CONSTRUCTION MAP

The map below indicates the location of capital improvement projects in the Town of Marana.

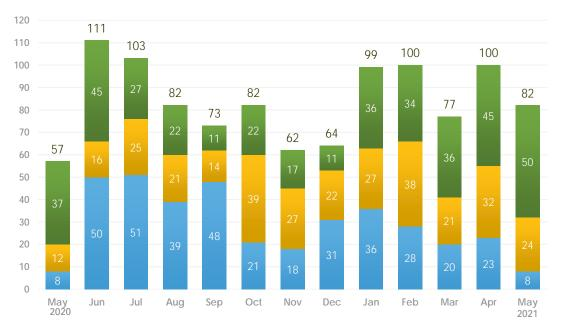


BUILT ENVIRONMENT

SINGLE FAMILY RESIDENTIAL PERMITS - BY REGION



SINGLE FAMILY RESIDENTIAL PERMITS - MONTHLY TREND



COMMERCIAL/OTHER PERMITS



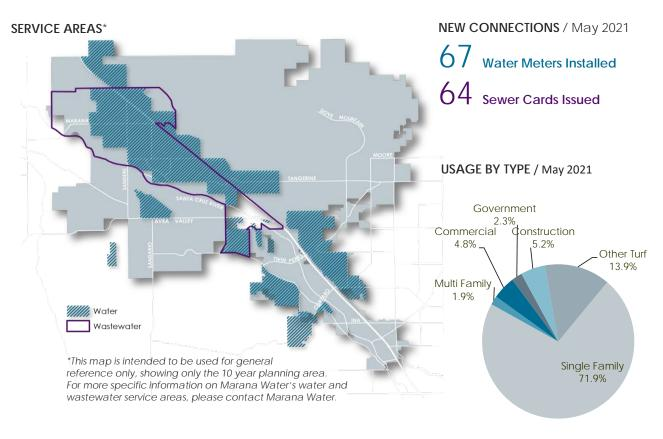




32 Solar Permits

RESOURCE MANAGEMENT

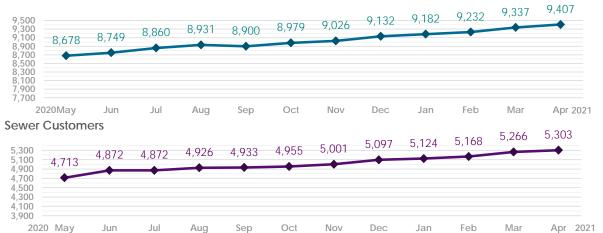
WATER/WATER RECLAMATION



Millions of Gallons Billed Per Month

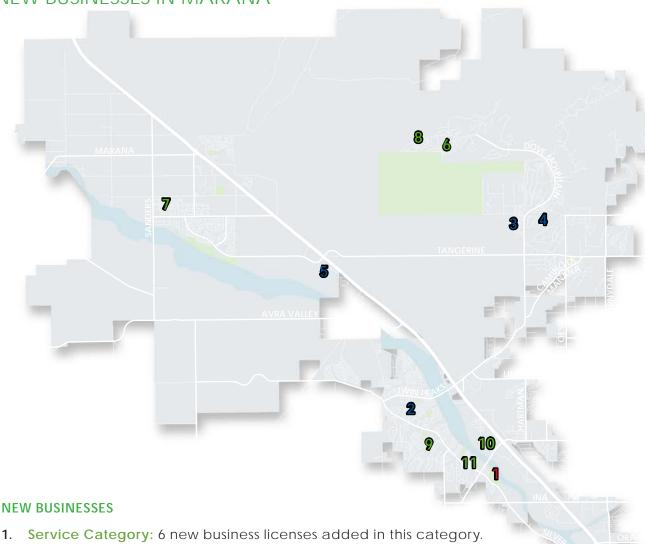


Water Customers



ECONOMIC VITALITY

NEW BUSINESSES IN MARANA



- **Retail Category**: 3 new business licenses added in this category. 2.
- Restaurant Category: 0 new business license added in this category. 3.
- Contractor Category: 1 new business license added in this category. 4.
- Online Sales Categry: 1 new business license added in this category. 5.

PFOPIF AND COMMUNITY

MARANA ANIMAL SERVICES

Service Metrics - April 2021

Pet Licenses Issued: 351
Stray Pets: 22
Stray Pets Returned to Owner: 13

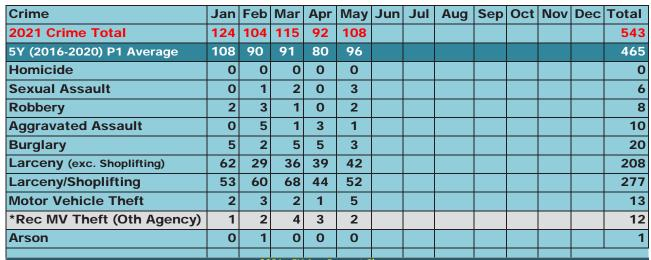
Licensing Revenue: \$9,370.00 Program Donations: \$334.00

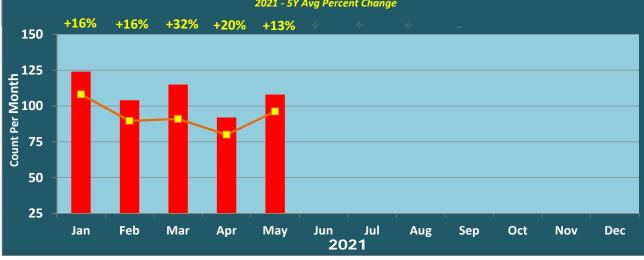
Pet Adoptions: 56

PUBLIC SAFETY

Crime Data - May 2021

Marana Police Department May Crime Report





Data Source/Extraction Date: Spillman OFNS, 6/2/2021. Classifications may change as a result of quality control and reclassifications. Disclaimer: The data extraction parameters applied are specific case classification codes as defined by FBI definitions.

Crime Analyst Janice Moser