# NARANA, ARIZONA YOUR TOUR

# COUNCIL COUNCIL EXECUTIVE REPORT November 2015





maranaaz.com

### YOUR TOWN

# INTRODUCTION

This issue of the Council Executive Report provides a summary of the Town's performance during November 2015. The information is organized in sections based on the Town's General Plan:

LAND MANAGEMENT: How Marana plans to use the land and where the Town expects growth.

BUILT ENVIRONMENT: Man-made structures built on the land. It is used to describe all structures, facilities and other physical infrastructure, and includes urban and rural development, telecommunications, utility networks, transportation systems, and sewer treatment and conveyance systems.

PEOPLE AND COMMUNITY: Marana values its citizens, businesses and visitors and strives to create a high quality of life. This theme ensures that citizen, business and visitor needs are addressed equally and includes public safety, parks and recreation, economic vitality and community involvement.

RESOURCE MANAGEMENT: Provides guidance in managing Marana's renewable and non-renewable resources. Elements include open space and trails, cultural resources, water resources and energy.

NATURAL SYSTEMS: Natural resources that we rely on to exist: land, air, water and biological systems.

# COUNCILMEMBERS

Mayor Ed Honea Vice Mayor Jon Post Councilmember David Bowen Councilmember Patti Comerford Councilmember Herb Kai Councilmember Carol McGorray Councilmember Roxanne Ziegler

# TABLE OF CONTENTS

### LAND MANAGEMENT

New Submittals
----------------

### **BUILT ENVIRONMENT**

Activities
Single Family Residential Permit Reports
Permits Issued - November

### PEOPLE AND COMMUNITY

PUBLIC SERVICES AND SAFETY	
Citizen Requests	
ECONOMIC VITALITY	
Business Licenses	

### RESOURCE MANAGEMENT

Water New Connections1	0
Water Service Provision1	1

Report compiled by Gilbert Davidson, Town Manager Tony Hunter, Management Assistant





## LAND MANAGEMENT

This table outlines Development Services projects in November Projects can be in process for various lengths of time and will show up for several months after initial submittal until completed.

PROJECT	DESCRIPTION	STATUS
Living Development	Salem Marana Investments is developing a 101,350SF assisted living facility with 118 beds on four acres within Continental Crossing Final Plat, west of Silverbell Road at Continental Reserve Loop.	1st submittal in review
	DESCO Southwest is subdividing the 25 acres of Block 4 of the Continental Reserve Final Block Plat into four lots in preparation for the construction of the Marana Assisted Living facility.	Waiting for 2nd submittal
	Oxford Realty Advisors is developing a 15,900SF office building intended for medical uses on parcel 3 of the Dove Mtn Centre II Final Plat located just east of the existing Dove Mountain retail center.	Waiting for 2nd submittal
Parcel 1 Resub Final	Vintage Partners is resubdividing Parcel 1 of the Marana Center Final Plat in order to create two, three acre parcels for the future development of a hotel and other commercial uses.	Waiting for 2nd submittal
	Surrounded by the Dove Mountain Gallery Golf Course, the final phase of this Gallery subdivision will create 106 lots on 44.4 acres of land.	Waiting for final submittal
	Sharpe & Associates is platting a 116.7 acre, private street subdivision with 197 lots located on the south side of Tangerine Road east of Twin Peaks Road.	To Town Counci Dec. 1
	Cottonwood Properties is platting a 65.4 acre, private street subdivision with 183 lots located off of Dove Mountain Blvd. in the southwest corner of the Specific Plan area.	Waiting for final submittal
Twin Peaks Vista Preliminary Plat	Mr. and Mrs. Richard Neter are platting a 24 acre, private street subdivision with 58 lots on the west side of Twin Peaks Road at Camino de Manana.	Waiting for 2nd submittal
Mountain IV Final	The fourth phase of the Del Webb subdivision that plats an additional 68 lots on 26 acres of land in Dove Mountain.	Waiting for 2nd submittal
	Red Point Development is platting a 131.6 acre subdivision located on the west side of Hartman Lane. Fourteen custom home sites are planned north of the Hardy Wash as well as 251 homes sites and a new flood channel are south of the Hardy Wash.	Waiting for 2nd submittal
at Cascada	Red Point Development is proposing to rezone a portion of the Cascada Specific Plan area located north of of Linda Vista Road and land adjacent to Marana Center in order to create a 155 acre, mixed- use development.	To Planning Commission Dec. 16
	James Olding has resubmitted a 10 acre, four lot, custom home subdivision plat that has been dormant for over six years.	4th submittal in review
	Chick-fil-A, Inc. is developing a 4,900SF restaurant with drive-thru service on a one acre lot within the Target parking lot adjacent to Ina Road, east of Thornydale Road.	Waiting for 2nd submittal

## **BUILT ENVIRONMENT**

### CIP CONSTRUCTION REPORT

The table tracks the process of major construction and design projects in the Town of Marana.


Project Name	Project Percent Complete	Fund Source	Nov	Dec	Jan	Feb	March	April
Ina Rd and Bridge, Silverbell Rd To I-10	20%	Federal & Transport Fund	Desig	ŋn		Con	struct	
Luckett Road Extension	50%	PAG	Construct					
Tangerine Corridor Community Park	2%	Park Impact Fees			Design			Construct
Pines 1, Road Stabilization FY2016		HURF	Construct					
Constructed Recharge for Effluent	30%	Water Cap Fund, Water Grav Store,Renew	Advertise	Contract		Con	struct	
Ina Rd Right Turnbays onto Thornydale	45%	RTA Transport	All business open during		Construct			
Ina Rd Sidewalk (Thornydale/Meredith)	90%	RTA	Construct					
Marana Public Safety Facility	1%	1/2 Cent Sales, RICO, General Fund			Desigr	1		
Tangerine/Downtown Sewer Convey - Phase 1	30%	General Fund,	Contract			Construct		
Tangerine/Downtown Sewer Convey - Phase 2	25%	Wastewater Capital	Design	Advertise	Contract		Construct	
Twin Peaks Rd Shared Use Path Access	25%	Park Impact Fees	Design		Advertise	Contract	Cons	truct
Honea Heights Emergency Sewer Prog	40%	General Funds	Design					
2016 Pavement Preservation	50%	HURF	Weather Suspensio	n			Cons	truct
Sandario Road Sidewalk / Path	30%	RTA, Transport Fund	Advertise	Contract	Cons	truct		
Marana Road Realignment	5%	NW Impact Fee, Transport Fund			Desigr	1		
Continental Ranch 12A - 12B Restoration	30%	Transport Fund	Constr	ruct				
Ora Mae Harn Park Parking Reconstruct	0%	General Funds			Desigr	1		
Camino Martin/ Jeremy Place Reconstruction	30%	Transport Fund	Contract		Construct			
Cracker Barrel Rd Pavement Restoration	30%	Transport Fund, HURF	Design	Advertise	Contract		Construct	
Santa Cruz River Shared Use Path Phase III	30%	Federal Funds Park Impact			Desigr	1		
SUP EL Rio to Avra Valley Road	30%	Park Impact Fees, RTA	Design		Advertise	Contract	Cons	truct
Tangerine Rd.: I-10 to La Canada (CMAR)	15%	Impact Fees,	Desig	ŋn				
Tangerine Rd.: I-10 to La Canada (Design)	(Phase 1)	RTA, Transport Fund	Design					
Tangerine Rd.: I-10 to La Canada (Construction)		·			Constru	ct		











75 70 Monthl Totals 65 42 51 55 87 67 59 35 51 62 22 Jan. Feb. Mar. 60 55 Apr. May 50 45 Aug 40 Sep. Oct. 35 Nov. Dec. 30 25 SOUTHERN MARANA 20 ERN MARANA 15 10 0 APR. MAY JUN. JUL. AUG. SEP. OCT. NOV. DEC. JAN. FEB. MAR.

#### Northern Marana


Gladden Farms 9	1
San Lucas 8	3
Southern Marana	
Silverbell West R-10	1
Saguaro Bloom 8B	5

#### Eastern Marana (Dove Mountain)

Tortolita Reserve	2
Gallery 5	1
Golden Barrel	2
Dove Mtn Resort	1
Casa Sevilla	2
Del Webb I	3
Del Webb II	1



PERFORMANCE SUCCESS RATES



### YOUR TOWN

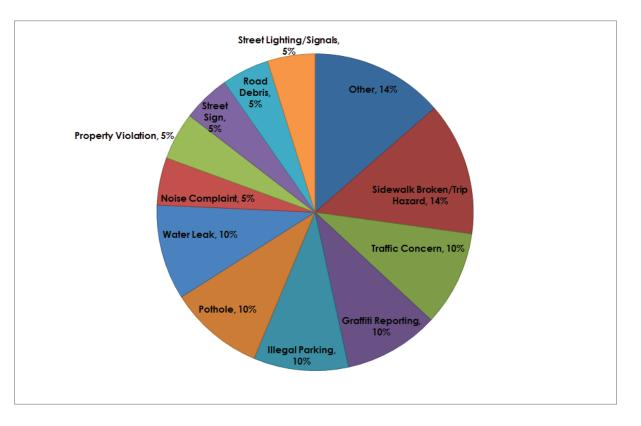


### PEOPLE AND COMMUNITY

PUBLIC SERVICES AND SAFETY

Citizen Requests Metrics – November 2015

Total Reports Submitted:	21
Total Reports Closed:	20
Average reports submitted per day:	0.7
Average time to close (in days):	4.05



\*\*For a full-text report of individual citizen requests, please contact the Town Manager's Office.

# ECONOMIC VITALITY

### BUSINESS LICENSES:

The following filed business licenses in November.

Name	Business Type	City of Origin	State of Origi
KINKAID CIVIL CONSTRUCTION LLC	CONTRACTOR	MESA	AZ
HEKMAT CONSTRUCTION	CONTRACTOR	LAGUNA NIGUEL	СА
R.E. CRAWFORD CONSTRUCTION LLC	CONTRACTOR	SARASOTA	AZ
AUTOMATION EZ LLC	MANUFACTURER	TUCSON	AZ
BLANCO'S RASPADOS	PEDDLER	TUCSON	AZ
ARIZONA CUSTOM LEIS LLC	PEDDLER	TUCSON	AZ
DIRK MARTIN	PEDDLER	ORO VALLEY	AZ
VINA BAGUETTE	PEDDLER	TUCSON	AZ
NICHOLAS MICHAEL SORENSEN	PEDDLER	ORO VALLEY	AZ
TYSON LANCE COX	PEDDLER	ORO VALLEY	AZ
TAYLOR RYAN COX	PEDDLER	ORO VALLEY	AZ
AMBER BARTON	PEDDLER	ORO VALLEY	AZ
dj desert desings	PEDDLER	TUCSON	AZ
DUALRUNNER	RETAIL	TUCSON	AZ
CARROL ANN'S COFFE LLC	RETAIL	TUCSON	AZ
US POLO ASSN	RETAIL	TUCSON	AZ
TWOSUNS HYDROPONICS	RETAIL	TUCSON	AZ
NATURE CREATION	RETAIL	TUCSON	AZ
GLOBAL CREATIONS	RETAIL	TUCSON	AZ
le creuset factory store	RETAIL	TUCSON	AZ
CURB A PEEL PROPERTY	SERVICE	SAHUARITA	AZ
OEJ ELECTRIC LLC	SERVICE	TUCSON	AZ
ASSOCIA ARIZONA	SERVICE	TUCSON	AZ
CONSTRUCTION SPECIALTIES	SERVICE	TUCSON	AZ
ENCANTADA POOLS INC	SERVICE	TUCSON	AZ
ARCH MINERALS	SERVICE	TUCSON	AZ
SECURITY INSURANCE SERVICE INC	SERVICE	TUCSON	AZ
ALLIANCE FIRE PROTECTION CO	SERVICE	TEMPE	AZ
ALLEGORY - COMMERCIAL	SERVICE	MARANA	AZ
SUMMIT COOLING & HEATING INC	SERVICE	TUCSON	AZ



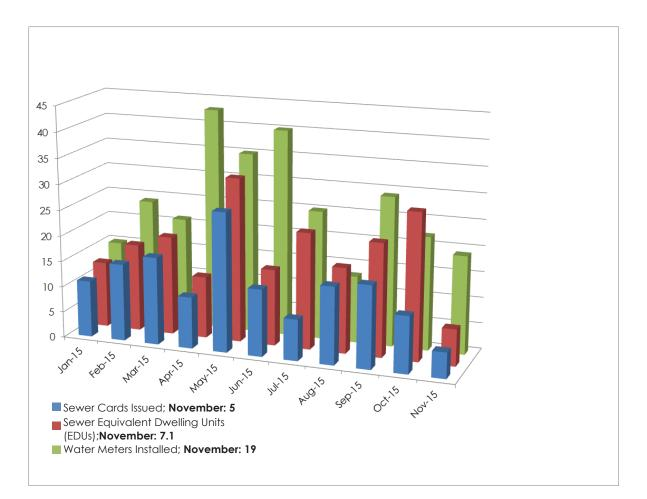


# **RESOURCE MANAGEMENT**

#### WATER

#### New Connections:

The chart below shows the number of water meters installed, sewer cards issued, and sewer equivalent dwelling units for the given month. A sewer card is issued during the building permit process for projects that are within the Town's service area, allowing the project to connect to the system. The impact fees associated with these cards are based on meter size, 5/8", %, 1", etc. The impact fees that went into effect on August 1, 2014 allow the Utilities Department to better track the revenue and capacity related to sewer cards issued through Equivalent Dwelling Units (EDUs). A 5/8" meter is the standard and has a value of 1 EDU, each larger meter size is then based off of this 1 EDU. The red bar shows the sewer EDUs for the cards issued during that month. The EDU measurement more accurately reflects the revenues collected and the capacity at the Marana Wastewater Treatment Facility.

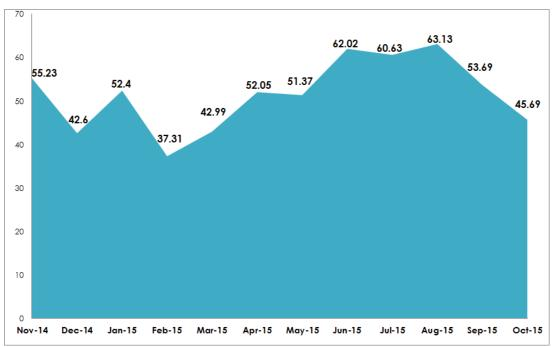


10



### SERVICE PROVISION

The following two figures give a picture of the status of the Water Department each month. This data will always be shown through the previous month due to data processing times. The graph below shows the gallons that the department has billed for that month. This is shown in millions of gallons per month, and reflects what the department is intending to collect for water commodity revenue. This information allows the department to track the water produced vs. the water for which the department is compensated.



#### MILLIONS OF GALLONS BILLED PER MONTH

The chart below shows the number of customers billed each month. These numbers fluctuate month to month for a few reasons; new meter connections from new homes, customers moving in and opening accounts, and customers moving out and closing accounts. These two figures, coupled with the data from the water and sewer meter connections chart, give an overall, high-level, snapshot of the status of the department.

#### 2014-2015 WATER & SEWER CUSTOMERS

DATE 2014 Oct 2014 Nov 2014 Dec 2015 Jan 2015 Feb 2015 Mar 2015 Apr 2015 May 2015 June 2015 July 2015 July	WATER CUSTOMERS 6,182 6,219 6,205 6,205 6,237 6,267 6,292 6,364 6,419 6,429 6,458	SEWER CUSTOMERS 2,307 2,344 2,356 2,364 2,382 2,398 2,445 2,469 2,449 2,449 2,508 2,531

